

# India Meteorological Department (Ministry of Earth Sciences)

#### **BULLETIN NO. 5 (BoB/02/2023)**

TIME OF ISSUE:1445 HOURS IST DATED: 10.05.2023 FROM: INDIA METEOROLOGICAL DEPARTMENT (FAX NO. 24643965/24699216/24623220)

TO: CONTROL ROOM, NDM, MINISTRY OF HOME AFFAIRS (FAX.NO. 23093750)

**CONTROL ROOM NDMA (FAX.NO. 26701729)** 

**CABINET SECRETARIAT (FAX.NO.23012284, 23018638)** 

PS TO HON'BLE MINISTER FOR S & T AND EARTH SCIENCES (FAX NO.23316745)

**SECRETARY, MOES (FAX NO. 24629777)** 

H.Q. (INTEGRATED DEFENCE STAFF AND CDS) (FAX NO. 23005137/23005147)

**DIRECTOR GENERAL, DOORDARSHAN (23385843)** 

**DIRECTOR GENERAL, AIR (23421105, 23421219)** 

**PIB MOES (FAX NO. 23389042)** 

**UNI (FAX NO. 23355841)** 

D.G. NATIONAL DISASTER RESPONSE FORCE (NDRF) (FAX NO. 26105912, 2436 3260)

**DIRECTOR, PUNCTUALITY, INDIAN RAILWAYS (FAX NO. 23388503)** 

CHIEF SECRETARY, ANDAMAN & NICOBAR ISLANDS (FAX NO. 03192-232656)

CHIEF SECRETARY, GOVT. WEST BENGAL (FAX NO. 033-22144328)

CHIEF SECRETARY, GOVT. OF ODISHA (FAX NO. 0674 -2536660)

CHIEF SECRETARY, GOVT. OF ANDHRA PRADESH (FAX NO. 0863-2441029, 08645-246600)

CHIEF SECRETARY, GOVT. OF TAMIL NADU (FAX NO. 044-25672304)

**CHIEF SECRETARY, GOVT. OF PUDUCHERRY (FAX NO. 0413-2337575, 2334145)** 

**CHIEF SECRETARY, GOVT. OF TRIPURA (FAX NO. 0381-2414013, 2413200)** 

**CHIEF SECRETARY, GOVT. OF MIZORAM (FAX NO. 0389-2322745, 2320588)** 

CHIEF SECRETARY, GOVT. OF ASSAM (FAX NO. 0361-2260900)

CHIEF SECRETARY, GOVT. OF MANIPUR (FAX NO. 0385-2452629)

CHIEF SECRETARY, GOVT. OF NAGALAND (FAX NO. 0370-2270057)

## Sub: Deep Depression over southeast Bay of Bengal

The deep depression over southeast Bay of Bengal moved north-northwestwards with a speed of 12 kmph during past 06 hours and lay centered at 1130 hours IST of today, the 10<sup>th</sup> May 2023 over the same region near latitude 9.1°N and longitude 88.7°E, about 520 km southwest of Port Blair, 1410 km south-southwest of Cox's Bazar (Bangladesh) and 1300 km south-southwest of Sittwe (Myanmar).

It is very likely to move north-northwestwards and intensify gradually into a cyclonic storm over the same region by tonight. Then continuing to move north-northwestwards, it will gradually intensify further into a severe cyclonic storm by 11<sup>th</sup> May morning and very severe cyclonic storm by 11<sup>th</sup> May mid-night over southeast and adjoining central Bay of Bengal. Thereafter, it is likely to recurve gradually, move north-northeastwards from 12<sup>th</sup> May morning. It is likely to weaken slightly from 13<sup>th</sup> May evening and cross southeast Bangladesh and north Myanmar coasts between Cox's Bazar (Bangladesh) and Kyaukpyu (Myanmar) around forenoon of 14<sup>th</sup> May, 2023 with maximum sustained wind speed of 110-120 kmph gusting to 130 kmph.

## Forecast track and intensity are given below:

Date/Time (IST)	Position (Lat. ⁰N/ long. ºE)	Maximum sustained surface wind speed (Kmph)	Category of cyclonic disturbance
10.05.23/1130	9.1 /88.7	55-65 gusting to 75	Deep Depression
10.05.23/1730	9.7/88.1	60-70 gusting to 80	Cyclonic Storm
10.05.23/2330	10.3/87.7	75-85 gusting to 95	Cyclonic Storm
11.05.23/0530	11.0/87.6	90-100 gusting to 110	Severe Cyclonic Storm
11.05.23/1130	11.4/87.5	95-105 gusting to 115	Severe Cyclonic Storm
11.05.23/2330	12.5/87.6	115-125 gusting to 135	Very Severe Cyclonic Storm
12.05.23/1130	13.7/87.9	125-135 gusting to 150	Very Severe Cyclonic Storm
12.05.23/2330	15.1/88.7	130-140 gusting to 155	Very Severe Cyclonic Storm
13.05.23/1130	16.9/90.0	140-150 gusting to 165	Very Severe Cyclonic Storm
13.05.23/2330	19.0/91.5	130-140 gusting to 155	Very Severe Cyclonic Storm
14.05.23/1130	21.1/92.9	90-100 gusting to 110	Severe Cyclonic Storm
14.05.23/2330	23.1/94.2	50-60 gusting to 70	Depression

#### **Warnings:**

# (i) Rainfall (warning graphics enclosed)

❖ Andaman & Nicobar Islands: Rainfall at most places with

Heavy to very heavy rainfall at isolated places is likely till 11<sup>th</sup> May.

Heavy rainfall at isolated places over Andaman Islands is likely on 12<sup>th</sup> May.

- ❖ Tripura & Mizoram: Rainfall at most places with
  - Heavy rainfall at isolated places is likely on 13<sup>th</sup> May and heavy to very heavy rainfall at isolated places on 14<sup>th</sup> May.
- ❖ Nagaland, Manipur & south Assam: Rainfall at many places with Heavy rainfall at isolated places is on 14<sup>th</sup> May.

## (ii) Wind warning:

#### **❖** Andaman & Nicobar Islands:

Squally wind speed reaching 50-60 kmph gusting to 70 kmph is likely to prevail till 11<sup>th</sup> May.

#### ❖ Andaman Sea:

Squally wind speed reaching 50-60 kmph gusting to 70 kmph is likely to prevail over south Andaman Sea till 11<sup>th</sup> and over North Andaman Sea till 12<sup>th</sup> May.

#### Southeast Bay of Bengal:

Squally wind speed reaching 50-60 kmph gusting to 70 kmph are prevailing and likely to become 60-70 kmph gusting to 80 kmph from today evening;

Gale wind speed reaching 90-100 kmph gusting to 110 kmph from 11<sup>th</sup> morning and 120-130 kmph gusting to 140 kmph by 12<sup>th</sup> morning to afternoon and decrease thereafter becoming squally wind speed reaching 50-60 kmph gusting to 70 kmph on 13<sup>th</sup> May.

#### Adjoining areas of southwest Bay of Bengal:

Squally wind speed reaching 45-55 kmph gusting to 65 kmph is likely during 10<sup>th</sup> and 11<sup>th</sup> May.

#### Eastcentral Bay of Bengal:

Squally weather with wind speed reaching 40-50 kmph gusting to 60 kmph are prevailing and likely to become 60-70 kmph gusting to 80 kmph by 11<sup>th</sup> morning;

Gale wind speed reaching 80-100 kmph gusting to 120 kmph on 11<sup>th</sup> evening,130-140 kmph gusting to 150 kmph from 12<sup>th</sup> May evening and 140-150 kmph gusting to 165 kmph on 13<sup>th</sup> May forenoon, and then gradually decrease becoming 100-110 gusting to 120 by 14<sup>th</sup> May morning.

## Westcentral Bay of Bengal:

Squally weather with wind speed reaching 40-50 kmph gusting to 60 kmph are likely to prevail from 11<sup>th</sup> morning.

It would gradually increase becoming gale wind speed reaching 60-70 kmph gusting to 80 kmph from 11<sup>th</sup> May evening;

Gale wind speed reaching 110-120 kmph gusting to 130 kmph on 12<sup>th</sup> morning and becoming 90-100 kmph gusting to 110 kmph from 13<sup>th</sup> May morning and gradually decreases thereafter.

## Northeast Bay of Bengal:

Squally wind speed reaching 50-60 kmph gusting to 70 kmph is likely on 12<sup>th</sup> May. Gale wind speed reaching 70-80 gusting to 90 likely to commence from 13<sup>th</sup> morning and gradually increase and becoming 130-140 kmph gusting 150 kmph during 13<sup>th</sup> evening and night. Subsequently, it is likely to decrease to 120-130 kmph gusting to 140 kmph on 14<sup>th</sup> May forenoon and significantly decrease thereafter.

## **❖** Adjoining areas of Northwest Bay of Bengal:

Squally wind speed reaching 50-60 kmph gusting to 70 kmph is likely from 13<sup>th</sup> May to 14<sup>th</sup> May forenoon and decrease thereafter.

## Tripura, Mizoram & south Manipur:

Squally wind speed reaching 50-60 kmph gusting to 70 kmph is very likely to prevail on 14<sup>th</sup> May.

## (iii) Sea condition

#### ❖ Andaman Sea:

Rough to very rough over south Andaman Sea very likely to prevail till today evening. Very rough to high over Andaman Sea from 10<sup>th</sup> evening to 11<sup>th</sup> May.

Very rough to rough over north Andaman Sea during 12<sup>th</sup> May.

#### ❖ Southeast Bay of Bengal:

Rough to very rough very likely to prevail till today evening..

Very rough to high from 10<sup>th</sup> evening to 11<sup>th</sup> May.

High to very high on 12th May.

## Eastcentral Bay of Bengal:

Rough to very rough very likely to prevail till today evening.

High to very high from 10<sup>th</sup> evening to 11<sup>th</sup> May.

Very High to phenomenal during 12<sup>th</sup> & 13<sup>th</sup> May.

## Westcentral Bay of Bengal:

Rough to very rough very likely to prevail till today evening.

Very rough to high from 10<sup>th</sup> May evening to 11<sup>th</sup> May.

High to Very High on 12th May.

## Northeast Bay of Bengal:

Rough to very rough on 12<sup>th</sup> May.

Phenomenal to very high during 13<sup>th</sup> & 14<sup>th</sup> May.

#### (iv) Fishermen Warning (warning graphics enclosed)

- Fishermen, ships, boats and trawlers are advised not to venture into southeast Bay of Bengal and south Andaman Sea till 11<sup>th</sup> May, central Bay of Bengal and north Andaman Sea till 14<sup>th</sup> May morning, and into northeast Bay of Bengal during 12<sup>th</sup>-14<sup>th</sup> May.
- ❖ Those over central Bay of Bengal and north Andaman Sea are advised to return by today, the 10<sup>th</sup> May.

## (v) Advisory

- Regulation of tourism and offshore activities and shipping near Andaman & Nicobar Islands till 13<sup>th</sup> May.
- Regulation of shipping activity over the sea areas of southeast Bay of Bengal and Andaman Sea till 12<sup>th</sup> May, eastcentral Bay of Bengal till 14<sup>th</sup>, and westcentral Bay of Bengal till 13<sup>th</sup> May.
- ❖ Regulation of shipping activity over the sea areas of northeast Bay of Bengal during 12<sup>th</sup>-14<sup>th</sup> May.

The system is under continuous surveillance and the next message will be issued at 2030 hours IST of today, the 10<sup>th</sup> May 2023.

(Trisanu Banik)

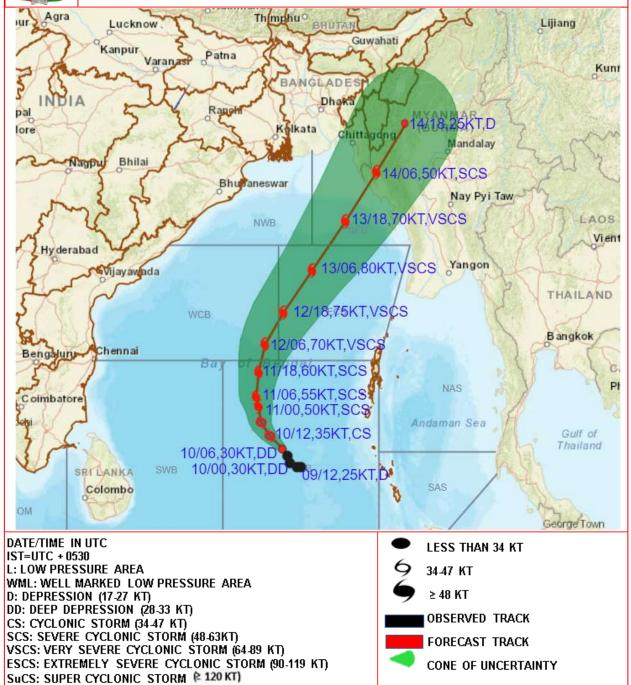
Scientist C, Cyclone Warning Division, New Delhi

Copy to: ACWC Kolkata/ ACWC Chennai/ CWC Bhubaneswar/CWCVisakhapatnam/MO Port Blair

IMD, DELHI

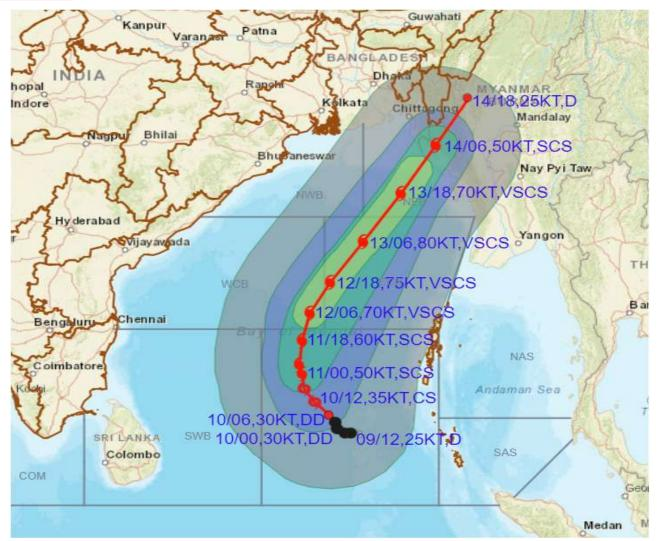


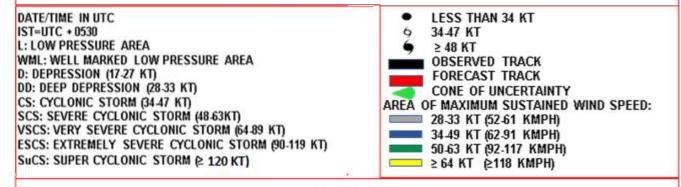
OBSERVED AND FORECAST TRACK ALONGWITH CONE OF UNCERTAINITY OF DEEP DEPRESSION OVER SOUTHEAST BAY OF BENGAL BASED ON 0600 UTC (1130 IST) OF 10<sup>TH</sup> MAY 2023.





OBSERVED AND FORECAST TRACK ALONGWITH QUADRANT WIND DISTRIBUTION OF DEEP DEPRESSION OVER SOUTHEAST BAY OF BENGAL BASED ON 0600 UTC (1130 IST) OF 10<sup>TH</sup> MAY 2023.





IMPACT OVER THE SEA				
MSW (knot/kmph)	Impact	Action		
28-33 (52-61)	Very rough seas	Total suspension of fishing operations		
34-49 (62-91)	High to very high seas	Total suspension of fishing operations		
50-63 (92-117)	Very high seas	Total suspension of fishing operations		
≥ 64 (≥118)	Phenomenal	Total suspension of fishing operations		

